Urban Land Management Legal and Institutional Framework from Governance Dimension -The Case of Gelan and Lega Tafo Lega Dadi Towns

Fraol Udessa*, Dagnachew Adugna, Liku Workalemahu

Addis Ababa University, Addis Ababa, Ethiopia

Abstract Urban land legal and Institutional frameworks, synchronized for effective urban land management in most developing countries are highly constrained, to promote efficient urban land management. Therefore these papers critically assess the extent of good governance practices in urban land management legal and institutional framework the case of Gelan and Lega Tafo Lega Dadi towns, Ethiopia. The research approach adopted is qualitative and quantitative. The strategy used is mixed-method and the instruments employed were questionnaires, face-to-face interviews, focus group discussion, documents reviewed. The quantitative data sets obtained were analyzed using SPSS and the qualitative data were analyzed using content analysis. The results revealed that the urban land management process approach to address the quest of weak governance in urban land management through functional legal cadastre designed by government practically does not implemented. Urban land tenure rights in part do not legally recognize and protected in practice due to the absence of legal framework and policy which define the identity of the aboriginal community related to urban land. Undefined land for the public purpose can't encourage landholders to efficiently use their land since public land to be transferred to undefined private users in name of public purpose. Finally, the processes for recognition of land rights were not in line with the norms of the people and the mechanisms to stop illegal land sales increase the trouble of the communities involved in urban land transactions and, the decision-making process in land use plan at town's level was not inclusive.

Keywords Urban Land Management, Good Governance, and Legal and Institutional Framework

1. Introduction

Urban centers in developing countries have shown development and distribution of new settlements to be disorganized and making it very difficult for the development authorities to govern and manage such settlements as a result of varying factors. The United Nations Population Fund Projects (UNPF) has shown that sub-Saharan Africa's urban population will double between 2000 and 2030 and this would take place in the urban areas (CIA, 2007). The problems of the urban areas to be envisaged as a result could include amongst others poor housing, poor basic infrastructure, poor environmental quality and urban land dispute. Generally bring about changes in the unique urban landscape of the settlements, urban management sytem, and urban socio economic development (Wapwera et al. 2015). These changes are evident as physical planning problems and can best be addressed by the transformation processes involving key

aspects of urban management through land use planning using their policy guide. Failures of these have manifested in the numerous physical planning problems; Urban sprawl, slums and environmental degradation as observed in most developing countries such as India in Asia and Nigeria in Africa (Wapwera, S. D et al, 2015). The theory of Eminent Domain implies the right of the state to claim private property for state use. The principle underlying such gaining is that the appropriation must be for Public Purpose as it is called in Ethiopia. Land acquisition policy in combination with land use policy frames a set of land policy that is compliant to the major development goals which society strives to attain. Therefore, it is the political economy of development which ultimately shapes such land policy in urban development in the world. Land scarcity and demand in cities are also driving factors increasing the pressure on the governance of land management systems. Population growth and urbanization have a significant impact on driving up either value of land or land value which affects housing and property affordability for implementing planning functions and zoning regulations.

Land management in Africa, particularly Sub-Saharan Africa has presented a variety of challenges due to its historical, social, political, and cultural diversity. High

Received: Dec. 6, 2020; Accepted: Jan. 22, 2021; Published: Feb. 26, 2021 Published online at http://journal.sapub.org/ajgis

^{*} Corresponding author: ufraol@gmail.com (Fraol Udessa)

profile land grabs and illegal state land capture, land insecurity and lack of public participation in the land decision-making process are being exposed across several African nations. Like other African countries, urban land management practices across Ethiopia highlights worrying signs and indication of serious urban land management problems. Gelan and Lega Tafo Lega Dadi towns are no exception.

Under the Federal Democratic Republic of Ethiopia, urban land is governed and administrated by the urban land leasehold law which has been amended three times since its first application in 1993 (proclamation, 80/1993, 272/2002, and 721/2011). On the other hand urban land-related laws like proclamations No.574/2008 and the No. 818/214 also included. All these legislations have primarily aimed to promote efficiency and effectiveness in urban land governance. However, the objective to promote good governance in urban land management appears to be a frightening statutory forecast due to gaps under the law itself and in the course of enforcement. Empirical studies indicate that urban land institutional and legal framework does not promote good governance in urban land and discourage the widespread unethical practices from the government (World Bank 2016). Survey results conducted on different Ethiopian cities i.e. Bahir Dar, Addis Ababa, Hawasa, Dire Dawa, and other cities in Ethiopia by Shewakena Aytenfisu (2016), Gizachew Birhanu (2016), Berhanu, et al, (2015), (Melesse et al. (2014) and Nigussie (2016) underlined that gaps and weaknesses in the legal framework widen opportunities for urban land management and land governance were generally weak and surrounded by a growing number of challenges. These include Lack of coordination of the existing institutions, insecurity of tenure and illegal land settlements, displacement, lack of societal participation in decision making, and weak capacity for enforcement and monitoring of laws and land use planning. Hence, the efficiency and effects of the urban land legal and institutional framework on urban land management at local government level is not clearly assessed yet. It would be significant if the Urban Land Management Legal and Institutional Framework implementation from Governance Dimension assessed at the local level. The choice of Lega Tafo Lega Dadi and Gelan towns because of these town's are vibrant towns proximity and surrounding capital cities of Addis Ababa and which has the same administrative structure and administered under Oromia regional state. Therefore this paper examines urban land management institutional and legal framework from the governance dimension by focusing on urban land right recognition, enforcement of the land rights, restriction of land rights, and Civic engagement on the policy framework.

2. Related Literature Review

Overview of legal and institutional framework

Governance and institutional issues are critical to urban land management in Africa, where institutional restructuring

and decentralization are often undertaken due to the weakness of the state and the importance of improving good governance cited in Sintayehu D. (2016). Conventional urban land management systems, whether they are established for fiscal, multiple purposes, have four main elements, these are: land registration, cadastral surveying and mapping, land valuation and land-use planning (Dale and McLaughlin, 1999). These elements characteristic in many land management systems worldwide. A country's land management systems can be ordered in many ways and can take the form of a centralized, decentralized or integrated land management system. Centralized systems use a centralized bureaucracy to carry out land management tasks, thereby relying on a single, closed approach. In decentralized land management systems, different land management functions are diversified and shared among different governance. (Ibd). Good efficiency agencies effectiveness feature prominently in integrated land governance as a means to ensure sustainable land management. The government of Ethiopia strongly conforms to the principles of decentralization. Ethiopia start to decentralized government system in 1991. In a while, the FDRE constitution paved the way for a democratic system of government whereby people at all levels could excercieto participate in political, social and economic affairs. Hence, the constitution attempts to encourage self-rule at all levels and involvement of the people in the formulation of improvement policies and programs. Following the decentralized governance system, regional states have established land management institutions with varied scope of responsibility. Furthermore, land management institution is understood as institutions, in urban areas, that are mandated in allocating land, protecting interests, solving disputes, planning, and managing the use of land. However the land recognition rights and enforcement procedures and public participation in urban land management in local areas does not examined yet.

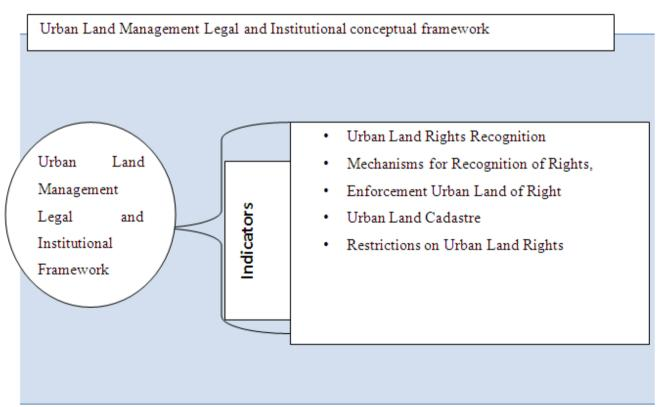
Governance in Urban Land Management

The concept of governance has become well-known when sustainability requires the concern of balancing social, economic, and environmental components in the decision-making process in few past decades. Urban Land governance concerns the set of rules, process, and structures via which decisions are prepared about access to urban land and its use, the means the decisions are made and enforced, the way that rival interests in urban land are managed (FAO, 2009). It contain state structures such as land management, courts, and municipalities responsible for the urban land. It also covers the legal and policy framework for land, as well as traditional practices governing land transactions, inheritance, and dispute resolution systems (FAO, 2009). Currently, the discussion about governance has continued in various disciplines, even though the definition and concept remain debatable (Olowu, 2002). In this line, Sheng (2010) as cited in Samsudin (2014) perceptively states that governance is a complex concept because it has been described in various ways and the concept of governance varies widely, which is one side debate may refer to the quality of the public delivery system for society and on the other side may concern about the development of the appropriate institutional framework. Land governance refers to the rules and the structures that rule and arbitrate relationships, decision-making, and enforcement of the decisions taken on urban land. The rules and structures of land tenure can be formal (i.e. Laws, regulations, and by-laws administered by parliaments, courts, and municipal councils) as well as informal or customary or a group of them (Temesgen, 2020).

On the other hand, the word governance can be defined in a variety of theoretical dimensions. Governance in the urban land executive is very important in many areas, as land management, especially in developing countries, grows increasingly vulnerable to maladministration. Whether pit or grand Corruption is linked to weak governance in developing countries where having power over land is considered as a means of controlling political and economic power and privilege through fraud (FAO, 2007). Weak urban land governance is also linked to increasing insecurity in property rights and a soaring level of bribery and corruption in urban land management activities, particularly in the developing

world. Studies conducted by Burns and Dalrymple (2008) in developing countries have witnessed that cities are unable to provide affordable urban land in sufficient quantities, particularly for the urban poor, because of inefficiency and ineffectiveness of land management. Regarding this, they pointed out that a Weak institutional and legal framework will affect the poor in particular and may leave them marginalized and outside the law.

To evaluate Urban Land Management Legal and Institutional Framework from Governance Dimension requires precise and well-defined evaluation framework. According to K. Deininger, Selod, & Burns (2011), FAO (2007) and Word Bank (2013), the Land Governance Assessment Framework (LGAF) which was developed by the World Bank and its partners is one of the most well-known frameworks used to evaluate the good governances in the urban land management. Therefore, based on the objective of these studies the (LGAF) is used to assess Urban Land Management Legal and Institutional Framework from Governance Dimension. Because of, LGAF is one of the most comprehensive and diagnostic tool frameworks for the evaluation of urban land governance from in a different perspective.



Legal and Institutional Framework Governing Urban Land (Source; Adapted from world Bank (2007))

Institutions are a set of norms, values, and beliefs that have been formed to ensure that targets are achieved while the framework is the linkage that supports two or more subsystems ensuring the easy flow of information/data from one subsystem to another. For this research, the components

of the institutional framework considered are as institutions urban land governance framework. The institutional framework is the linkage that ensures an effective flow of information from one part of a system to another. The major components of the institutional framework include; the

governance framework, the organizational framework,, and legislative framework, and the administrative framework (structure). The frameworks determine the control of of efficient land use management of urban development (Gupta, 2001; Goldratt, 2004). There are many reasons for the the constraints of the urban land institutional and legal framework. The constraints can be caused by the the limited provision of one form of support or another, depending on the nature of the constraints. These could be caused by a lack of hierarchy, conflicts, and compromises. Constraints are ion to planning frameworks based on limited resources, laws and regulations,, and the need to avoid harming a system The constraints to be considered include; political, cultural, institutional, legal, knowledge, physical,, and analytical constraints Gupta, (2001). In urban land management decision-making style depends upon various internal and external constraints. The channels through instructions are passed is either from bottom-up or top-down and could be a major cause of constraints leading to non-achievement of the stated goals of the urban land governances involved in the and use and management of the urban areas. The World Bank (2006) considers; voice and accountability, political stability and absence of violence, government effectiveness, regulatory quality, and rule of law and the control of corruption to be good indicators of controlled weak governance in urban land management. The absence of a political will to initiate, and implement strategies could be a main restraint in most societies irrespective of their origin.

Cultural constraint Culture is that invisible and often complex system of beliefs and practices that determines how people act in urban land management which is often burdened with difficulty. Land policies must conform to the cultural norms of the community, from design to adoption and successful implementation. Cultural context is mystifying because it varies from one area to another's. The acceptance of a land policy by members of a community will go a long way to ensuring the implementation of a policy. Therefore these kinds of the institutional and legal framework in urban land management do not assess in Ethiopian urban land policy at the local level.

Urban Land Management System in Ethiopia

Ethiopia's legal system is hierarchical mainly at federal and regional levels. It gives the regional government's considerable autonomy over land administration systems. Each Regional state government strives to include and interpret the federal land policy and ensure the harmony of systems in their peculiarities as the land tenure systems and the socio-economic context varies across regions. Whereas the Federal land policy guidelines and legal framework provide broader statements, regional proclamations set out detailed provisions reflecting their differences. The decentralization of powers to regions and local level administrations provides the room and flexibility for incorporations of these variations. Alemie in his recent work (2015) revealed the land policy and law-making process in

the three government regimes (Imperial, Derg, and EPRDF). He argued the level of participation in the land policy and law-making process is very minimal if "not nonexistent". The law-making process in Ethiopia is entirely a government affair and stakeholders are rarely asked or consulted on proposed laws that affect their lives. Conversely, Ethiopia's legal framework on urban land contains its constitution and follows land laws enacted by the Federal Government for rural and urban land management the law being introduced that define and differentiated rural land from urban land started in the 1970s. The then military Government of Ethiopia enacted proclamation 47/1975 to nationalize all urban lands and extra-urban houses. Hence, since 1975, Ethiopia administers and manages urban lands by establishing different legal systems and different institutions. proclamations were repealed and Many successively. The current land laws include proclamation 455/2005 enacted for compensation matters, proclamation 721/2011 for urban land administration/lease law, and proclamation 818/2014 for urban land registration. There are also regional constitutions, laws, regulations, and directives. The federal constitution (Article 40) states that the right to ownership of rural and urban land, as well as of all-natural resources, is exclusively vested in the state and the people of Ethiopia. The main concern of the Government in advocating state ownership is that private ownership will lead to the concentration of urban land in the hands of few people who can buy resulting in the eviction of poor landholders and thus frustrating landlessness. Therefore urban land management institutional framework does not examine whether existing urban land policy legal and institutional framework helps promote efficient land management in the local level and its constraints to brought good governance in urban land management.

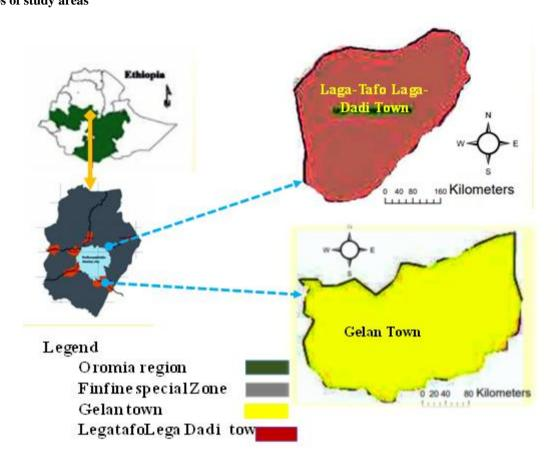
3. Research Methodology

Overview of Study Area

Gelan and lega Tafo lega Dadhi towns are emerging new cities. Gelan is located in Special Zone surrounding Finfinne in oromia regional state which located 25 km away from Addis Ababa in South-East direction or between 7°12'-9°14'N Latitudes and 38°32' - 39°32' E Longitudes. Whereas Lega Tafo lega Dadi is also located in Special Zone surrounding Finfinne located 21 km away from Addis Ababa in the North-East direction. Gelan boundary is physically attached to Addis Ababa and Dukam and the total area of the City is 75.16 km² (7516) hectares whereas lega tafo lega dadi town is bordered by Addis Ababa city and Sululta Wereda from the west and Northwest, by Berek Aleltu Wereda from the North, East and South with a total area of 7444.53 hectares. Currently, the population of Gelan town increase to male 31043 female 33687 total 64729 and Lega Tafo Lega Dadi town population also increase to male 17927 Female 22937 total 40864 (Lega Tafo lega Dadi and Gelan towns admin, 2019). Both towns were established after the

establishment of some investments around and have been grown by displacing and affecting the livelihood of local **The Maps of study areas**

farmers.



Research design

The study employed a qualitative and quantitative research approach to identify and understand gaps under the institutional and legal framework that brings weak governance in urban land management. The researcher selected the areas after critical observation and aims to assess the gap of urban land management legal and institutional focuses on national, regional, and town levels. Based on the aim to describe in detail the current performance of urban land institutional and legal framework, descriptive- case study types was employed. This research utilizes quantitative data generated by a cross-sectional survey questionnaire and qualitative data collected via key informant interview (structured interview) and focus-group discussion. In this study, quantitative data was measured using a Likert scale.

Sample Technique and Size

Non-probability and probability sampling techniques were employed to select samples from the population. The researchers purposely selected the key informants: from each towns, mayors, land management officials, each towns head of judicial in each town, four kebele officials from each town, investment offices and one 2 land experts, 2 urban planners expert, from each town were interviewed and totally 24

officials and experts were interviewed. From probability sampling, the researchers used systematic random sampling to identify respondents from each town and kebeles. The study population for this research consisted of the heads of households in two towns. According to the data obtained from Gelan and Lega Tafo Lega Dadi town administrations, their household numbers were Gelan 8722 and L/ Tafo L/Dadi 8173, a total of 16,895 and researchers would use Yamane's formula (1967), therefore, the sample size of household respondents would be determined by using the following formula

$$n=N/(1+N(e)^2)$$
 n=391.

The sample size for each town will be determined from the total sample size based on the household size of each town by the stratified sampling formula

• ni= (n/N)Ni where,

Hence

o Gelan = (391/16,895) 8722 = 202

o L/Tafo L/Dadi = (391/16,895) 8173 = 189

 \bullet Therefore 391 sample representatives would be considered in two towns as a respondent in survey questionnaires. Selecting a random starting point for independent household K=N/n, the formula would be used.

Besides researcher adds 20% of a sample size to increase the rate of return i.e 391*20/100= 78 questionnaires were distributed in addition to the determined sample size.

Data Analysis Method

The qualitative and quantitative data collected from respondents were analyzed descriptively. In the process of mixed data analysis, qualitative data analysis was dominantly employed. Three hundred ninety-one (391) questionnaires were distributed to head of households and all questionnaires were returned and entered to SPSS version 20 for the statistical analysis. The result of statistical analysis is presented using percentages; tables and graphs while data collected through interviews, secondary data, and focus group were analyzed through interpretation, narration, and content analysis, and finally data collected through interview, focus group discussions, and questionnaires were triangulated.

4. Research Findings and Discussion

This paper examines urban land management institutional and legal framework from the governance dimension by focusing on urban land right recognition, enforcement of the land rights, restriction of land rights, and Civic engagement on the policy framework. Hence, the efficiency and effects of the urban land legal and institutional framework on urban land management at the local government level of Lega Tafo Lega Dadi and Gelan towns were assessed as follows.

4.1. Urban Land Rights Recognition

The legal recognition of existing land rights is a key element of good land governance in urban land management. But in the study area failure to define urban land rights, including individual, traditional, or other types of group rights, create tenure insecurity, reduce investments in land, increase the potential for conflict, and blocking urban land to more efficient uses. The detail of legal recognition of existing urban land right discussed as follows

4.1.1. Aboriginal Rights to Urban Land

Currently in Ethiopia cities or towns including study areas, there is no legal framework or policy which defines and preserves the identity/ culture of the aboriginal community related to urban land. Recently there are directives from the federal government related to the kept existing rights during expropriation which is not implemented and legally recognized. The interview conducted indicates that aboriginal communities are often marginalized and vulnerable to social, cultural, and political problems that they have following the establishment of the town. The lives and livelihoods of Oromo communities in the study areas especially those lives close to Addis Ababa cities continue to be found at risk by urban land management and federal and Oromia regional state government allocating land for urban residents and eager to attract investment, without taking an

account of the costs of aboriginal's communities. On the contrary, as part of the legal framework enacted at federal and regional levels considered as all land rights of landowners are recognized. All landholder's tenure rights are legally recognized as holders of the lands under their ownership. On the other hand, indigenous communities reside around and in the town areas, their land rights are ignored and disproportionately affected by government compulsory expropriation of land in the name of public purpose/investment by losing their land rights. Doubtfully Ethiopia is rich in ethnic diversity with various cultures and norms to land relation reveals, whereas there is no separate legal provision that defines the protections of those people to land rights. As a result of proximity to Addis Ababa and the high expansion of urban areas, residents of study areas become highly affected by socio-economic problems. For instance, since 2016 the states granted 866.6 hectares of land for the last 5 years in Gelan town to various purposes including different companies and investors. According to data obtained from Gélan town (2020) Over 436 households and 2180 families were already displaced from their land. Besides Interviews conducted with the key informants, groups revealed that displacement disrupts community structures and traditions, and means the loss of sacred and cultural sites. Generally, aboriginal rights are not recognized and not protected in practice in study areas. These practices seemed contradictory to the international human rights of aboriginal peoples which Ethiopia is obliged to respect and protect.

4.1.2. Urban Land Tenure Rights

The FDRE 1995 constitution maintained the state ownership of the land and under the issuance of the constitution, the mode of urban landholding changed: an urban land leasehold system was enacted in 1993 by proclamation 80/1993 (TGE 1993) which allowed the sale, transfer, mortgage, and rent of urban land. This law was repeatedly changed by proclamation 272/2002 (FDRE 2002) and proclamation 721/2011 (FDRE 2011).

Currently, the urban land tenure system for urban areas is broadly dealt with by the Urban Lands lease holding Proclamation No. 721/2011. It declares that all land in urban areas shall be transferred into the lease system which sustains the repealed proclamation No 272/2002 provisions means of land acquisition. Urban land lease law considers five means of urban land acquisition like an auction, negotiation, assignment, award, and lot. The municipal data shows that in study areas, auction/public sale is still the most utilized method to transfer land from urban land banks to investors because it helps increase the income of the town. Besides, the birthright/ inheritance are also one means of land and real property acquisition in study areas which practically implements when cases happened. However, the auction modality urban land transfer majority of the urban communities unable to afford. Currently to overcome this inefficiency of the land delivery Oromia regional state

encourages the urban communities to start to co-operate the housing system by asking lease initial price to become the owner of residential land which is again unaffordable for the majority and may benefit middle-income level communities. This magnifies the motivation of urban residents to employ the informal way of accessing land. The interview with key officials shows that the informal settlers illegally purchased land either from the urban fringe residing farmers, or speculators, or encroachers or squatting on public land by force. As indicated in table 1.1 the respondents were asked to rate their view on whether all Urban land tenure rights are legally recognized in practice. Accordingly, 157(40.2%) and 41 (10.5%) respondents were replied to disagree and strongly disagree, while 109(27.9%) and 56 (14%) respondents were replied agree and strongly agree and 28(7.2%) respondents replied undecided. Thus, from table 1.1 it can be stated that the majority of 157(40.2%) respondents were confirmed that all urban land tenure rights were not legally recognized in practice.

Table 1.1. Response Rates of Respondents on the Indicator of Urban Land Rights Recognition

Urban land tenure rights	Town o	f respondent			
are legally recognized in practice	Gelan	Lega Tafo Lega Dadi	Total	Percent	
strongly agree	28	28	56	14.3	
Agree	56	53	109	27.9	
Undecided	18	10	28	7.2	
Disagree	82	75	157	40.2	
strongly disagree	18	23	41	10.5	
Total	202	189	391	100	

Source: survey result, 2020

Furthermore, the survey result indicates that in the process of transforming rural land to urban use, many procedures have been taken place by respective actors. These long processes make land available for urban users to develop or to reserve as an investment, for future use or speculative purposes. The illegal land settlers in the urban fringe surrounding area either is through informal association or individually based squatting. Hence informal settlers face tenure insecurity until entering into lease via regularization.

One of the key changes in the current proclamation is that it underlines mandatory lease payment. This means all land in urban jurisdictions considered as lease land upon being defined as a developed cadastral parcel of land. Therefore, town administrations announce the developed parcel of holdings released into their auction system to transfer it to the potential buyers. The winner shall enter into a lease agreement with the town administration. Based on these objectives, permit/old landholdings shall be converted into the lease system. The proclamation has also declared that the conversions into the lease system by paying the lease initial price can be made when land is transferred to a third party via a modality other than inheritance. Hence old possession and newly leased land are merged, under urban jurisdictions.

Regardless of the lease proclamation, lease periods differ based on the land use function starting minimum from 50 years to maximum 99 years unless some exceptions for urban agriculture the lease period shall be 15 years. As a subject of rule, the lease contract will be renewed when both parties agreed. Nevertheless, when the town administration wants the urban land for other activities including change of urban planning, the contract shall not be renewed. The effect of the non-renewal of the contract is that the urban land might be taken after the exclusion of any property erected on the urban land by the landholder. There shall not be payment of compensation for any property damage caused by the owner. The town administration is empowered to take over the land together with the property thereon without any payment where the lessee has failed to remove the property within the period given. Thus, these processes cause tenure insecurity and slight demand to improve the property from the individual landowner's side.

On the other hand, mortgaging lease holding use rights are one form of tenure rights. However, proclamation 271/2011(23) limits the value of the leasehold right to the extent of the lease amount already paid. The proclamation has also prohibited the transfer of bare land or incomplete construction below 50% of its approved development design by the competent authority. Besides according to proclamation no.721/2011, art 24(4), market-based increment in land value is not considered for collateral purpose while building and its accessories constructed on a leasehold as well as the use right are subject to collateral. even if the regulatory restrictions on ownership and sale of land by owners entitled with use right have provided a range of benefits in urban development and redevelopment, easier for infrastructure installation, securing land for social and physical infrastructure through the state power of prominent sphere and helps municipality as controlling mechanism of land speculators, but, these controlling mechanism can bring tenure insecurity through limiting the property rights of the landowner.

Table 1.2. Response Rates of Respondents on the Indicator of Urban Land Rights Recognition

Urban land tenure	town of	f respondent		percent	
rights are legally protected in practice	Gelan	Lega Tafo Lega Dadi	Total		
strongly agree	19	18	37	9.5	
Agree	61	39	100	25.6	
Undecided	22	23	45	11.5	
Disagree	86	94	180	46.0	
strongly disagree	14	15	29	7.4	
Total	202	189	391	100	

Source: survey result, 2020

As indicated in table 1.2 the respondents were asked to rate their views on the urban land tenure rights are legally protected in practice. Accordingly, 180(46%) and 29 (7.4%) respondents were replied disagree and strongly disagree,

while 100(25.6%) and 37 (9.5%) respondents were replied agree and strongly agree and 45(711.5%) respondents replied undecided. Thus, from table 1.2 it can be stated that the majority of 180(46%) respondents were confirmed that urban land tenure rights were not legally protected in practice.

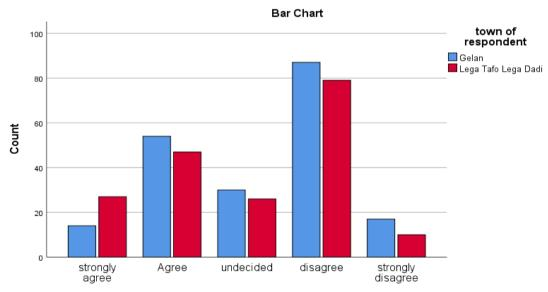
In addition to this interview was made with experts of urban land since the FDRE 1995 constitution maintained the state ownership of the land when land is needed for infrastructure/ public purposes the town administration can easily expropriate private land ownership without any limitation. The range and restriction of public purpose are undefined since the powers of expropriation are given to the state as a general. In addition to these, there is no observable limit to the state 's power of expropriating private property, even for private use purposes. The expropriation law may not openly define that land which belongs to the individual can be expropriated for transfer to an individual. Therefore this legal framework gap contribute to an environment for tenure insecurity on all private landholders and paves the way for most public land to be transferred to undefined private uses.

Furthermore, in study areas, the majority of urban communities demarcated from rural to urban, and still, more than 70 and 90% Lega Tafo Lega Dadhi and Gelan of residents are engaged in agriculture respectively. For instance in Lega Tafo town 274 households are engaged in agriculture and 2432 hect or lands are still used for mass cultivation like a rural area. Whereas in Gelan town 1278 households with 2907 hectares of land engaged in agriculture.

Interview with selected rural landholders with land delimited from rural to urban administration indicates that they could not build the house except the land use planning cover areas. Even after land-use planning covers the areas they are obligated to build the house according to the set standard for zoning. In addition to these demarcated communities, they do not benefit from electricity, water, infrastructure like urban communities. The discussion made with FGD revealed that these communities are more disadvantaged because of the demarcation of town. Therefore the resident of landowner surrounding the urban fridge and those demarcated in urban has little motive to invest in the property on their land because of land expropriation and zoning standards. These brought governance problems and increase the tenure insecurity in landowners.

Generally, Currently, the government set out policy direction and designed strategies, as well as the designed cadastre and land registration systems, may start to play a positive role in improving urban land governance in the decades to come, but the gradual and incremental approach to address the quest of tenure security through functional legal cadastre designed by federal and regional government practically does not implement in study areas due to a shortage of well-qualified personnel operating, material and resource are very challenging in the short and medium terms to implement properly.

4.1.3. Urban Land Transaction Rights



The existing urban land law recognizes the rights to make transaction for individual or group

Figure 1.1

The government enacted lease proclamation no.721/2011 for prevailing good governance as the foundation for institutional requirements for the development of an efficient, effective, equitable, and well-functioning land and landed property market. In the demonstrate tendency, before

enacting the lease proclamation, the urban land market is distorted by speculators by obtaining additional benefit from urban land development rather than developing the urban land effectively for the intended function. According to proclamation no.721/2011, article 24, (2-3), the seller is

eligible for only 5% of the profit from urban land increment value including the invested cost and bank interest rate while the current law allows the government to collect 95% of the land value increment. As indicated in figure 1.1 the respondents were asked to rate their view on whether the existing urban land law recognizes the rights to make a transaction for the individual. Accordingly, 166(42.5%) and 27(6.9%) respondents were replied to disagree and strongly disagree, while 101(25.8%) and 41(10.5%) respondents were replied agree and strongly agree and 56(14.3%) respondents replied undecided. Thus, from figure 1.1. it can be stated that the majority of 166(42.5%) respondents were confirmed that the existing urban land law unrecognized the full rights to make a transaction for the individual.

Besides, interviews conducted with land experts, municipal, and income and customs office revealed that the government could not stop the transaction of underutilized land as the sellers and buyers are engaged against the law for securing the value of the land for the transfers the right after 50% of the construction completed. But practically land lease owners still transact urban land without any constructing 50% and banned land to the other by making ties with the land sector officials and experts. Therefore urban land law recognizes the rights to make transactions for individuals or groups with the restriction of transfer price legally exists which is not practically implemented in study areas. But the transactions of the landholders without constructing more than 50% of land are considered illegal in proclamation 271/2011 in front of the legal framework. Therefore the existing urban land law did not fully recognize the rights to make a transaction for the individual.

4.1.4. Urban Land Rights to Efficient Uses

According to land lease proclamation 271/2011, there are

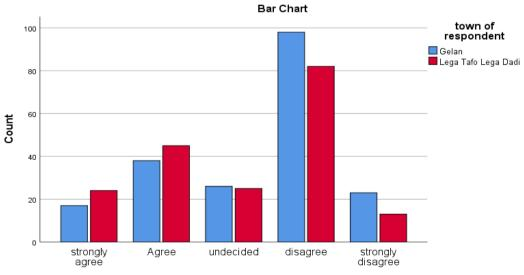
no laws that recognize the rights to efficiently use the land for individuals or groups occupied through illegal. An interview conducted with key informant group and FGD made with the urban community revealed that informal settlers in urban areas face tenure insecurity until probability enters into a lease through regularizing their land-use rights. Therefore illegal land settlers in the urban fringe surrounding area either is through informal association or individually based squatting cannot efficiently uses their land until probably gets land use rights. As indicated in table 1.3 the respondents were asked to rate their view on the existing urban land law recognizes the rights to efficient uses land for the individual. Accordingly, 159(40.7%) and 51(13%) respondents were replied to disagree and strongly disagree, while 98(25.1%) and 47(12%) respondents were replied agree and strongly agree and 36(9.2%) respondents replied undecided. Thus, from table 1.3 it can be stated that the majority of 159(40.7%) respondents were confirmed that the existing urban land law unrecognized the rights to efficient uses land for the individual.

 Table 1.3. Response Rates of Respondents on the Indicator of Urban Land

 Rights Recognition

The existing urban	town of	frespondent			
land law recognizes the rights to efficient uses land for individual	Gelan	Lega Tafo Lega Dadi	Total	percent	
strongly agree	18	29	47	12.0	
Agree	45	53	98	25.1	
Undecided	25	11	36	9.2	
Disagree	85	74	159	40.7	
strongly disagree	29	22	51	13.0	
Total	202	189	391	100	

Source: survey result, 2020



The existing urban land law recognizes the rights to efficient uses land for groups

Figure 1.2

In addition to these as indicated in figure 1.2, the respondents were asked to rate their view on whether the existing urban land law recognizes the rights to efficient uses land for the group. Accordingly, 180(46%) and 36(9.2%) respondents were replied to disagree and strongly disagree, while 83(21.2%) and 41(10.5%) respondents were replied agree and strongly agree and 51(13%) respondents replied undecided. Thus, from figure 1.2 it can be stated that the majority of 180(46%) respondents were confirmed that the existing urban land law recognizes the rights to efficient uses land for the group.

Also, the interviews made with experts revealed that urban land since the FDRE 1995 constitution maintained the state ownership of the land when land is needed for infrastructure/ public purpose the town administration can easily expropriate the private land ownership without any limitation. The range and restriction of public purpose are undefined since the powers of expropriation are given to the municipal as a general. In addition to these, there is no observable limit to the state's power of expropriating private property, even for private use purposes. The expropriation law may not openly define that land which belongs to the individual can be expropriated for transfer to an individual. Since the government wants the land for any development whether it is for public development or an unknown purpose, the government can displace landowners from his/her land. These undefined lands for a public purpose cannot encourage landowners to efficiently use them on their land since most public land to be transferred is too undefined private uses. Furthermore, for landholders those lands delimited from rural to urban administration, could not allow building anything unless the land use planning reached the areas. Consequently, landholders surrounding the urban fridge and demarcated in urban boundaries could not efficiently invest the property on their land because of land expropriation and zoning standards. Therefore the existing urban land law does not fully recognize the rights to efficient uses land for individual and groups.

4.1.5. Urban Land Uses Rights as Collateral

proclamation no.721/2011, article market-based increment in land value is not considered for collateral purpose while building and its accessories constructed on a leasehold as well as the use right is subject to collateral. The regulation on mortgage restriction is enforced. As per Proclamation No. 721/2011 article 24 (6), a building constructed on leasehold and its accessories shall be subject to the collateral where the right to the use of urban land is made as collateral or transferred. As per proclamation no.721/2011 as per article 24, (4), market-based increment in land values is not considered for collateral purposes. Therefore the recognition of existing urban land law recognizes the use of the rights as collateral for individuals or groups but the increment in land values is not considered for collateral purposes.

4.2. Mechanisms for Recognition of Rights

The systematic process of regularization or ways to upgrade tenure on a demand-driven basis is needed, and mechanisms to do so should be affordable, transparent, and consistent with existing tenure practices. But in study areas existing urban land rights are weak; using an irregular approach for the registration of rights increases the risk of urban land being concentrated in the hands of well-connected and powerful elites. The detail of Mechanisms for urban land recognition of rights discussed as follows

4.2.1. Regularization of Urban Land Use Right

The federal land framework law, based on the constitution, defines holding right as the right of any peasant farmer, urban resident, to use the land for agriculture and natural resource development. It allows them to lease and to give the land to members of his family or other lawful heirs. It includes the right to acquire property produced on his land by his labor or capital and to sell exchange and bequeath the same (FDRE, 2005) (Article 5/1). As indicated in table 2.1. The respondents were asked to rate their view on whether the regularization of urban Land ownership by the poor has been practiced aligns with local norms efficiently. Accordingly, 178(45.5%) and 49(12.5%) respondents were replied to disagree and strongly disagree, while 82(21%) and 33(18.4%) respondents were replied agree and strongly agree and 49(12.5%) respondents replied undecided. Thus, from table 2.1 it can be stated that the majority of 178(45.5%) respondents were confirmed that the regularization of Land ownership by the poor was not enforced to align with local norms efficiently.

Table 2.1. Response Rates of Respondents on the Indicator Of Mechanisms for Recognition Of Rights

The regularization	town of	frespondent			
of Land ownership by the poor have been practiced in line with local norms efficiently	Gelan	Lega Tafo Lega Dadi	Total	Percent	
strongly agree	7	26	33	8.4	
Agree	35	47	82	21.0	
Undecided	33	16	49	12.5	
Disagree	97	81	178	45.5	
strongly disagree	30	19	49	12.5	
Total	202	189	391	100.0	

Source: survey result, 2020

Besides the process of the recognition of informal rights in study areas does not align with the norms of the people. As indicated in table 2.2 the respondents were asked to rate their view on whether the regularizations of Land ownership by the poor have been practiced in line with local norms transparently. Accordingly, 162(41.4%) and 49(12.5%)

respondents were replied to disagree and strongly disagree, while 81(20.5%) and 42(10.7%) respondents were replied agree and strongly agree and 63(12.5%) respondents replied undecided. Thus, from table 2.2 it can be stated that the majority of 162(41.4%) respondents were confirmed that the regularizations of urban Land ownership by the poor were not enforced in line with local norms transparently.

Table 2.2. Response Rates of Respondents on the Indicator Of Mechanisms For Recognition Of Rights

The regularizations of	town of	respondent			
Land ownership by the poor have been practiced in line with local norms transparently	Gelan	Lega Tafo Lega Dadi	Total	Percent	
strongly agree	12	24	36	9.2	
Agree	37	44	81	20.7	
Undecided	38	25	63	16.1	
Disagree	82	80	162	41.4	
strongly disagree	33	16	49	12.5	
	202	189	391	100.0	

Source: survey result, 2020

According to the interview with the local communities resides in town and the urban fringe has their own traditional belief and the way they see lands before and after the establishment of the town. Then after the establishment of the town land-use plan.

Proposal and implementation didn't recognize the historical place (heritage) in the master plan and the name of the local name which related to the culture of the communities also changed into another name which brings inconvenience among the indigenous local communities. In addition to these the land regularization the landholders who have two or more wives are considered as one household during the formalization of land and compensation for displaced people from their land. Furthermore, landowners whose land demarcated from rural to urban administration could not build the house on their lands except the urban land use planning reached and standards is set for the zoning which is unaffordable for the majority of the urban communities. Also as indicated in table 2.3 the respondents were asked to rate their view on whether the Regularized Land ownership by the poor in line with local norms without discrimination. Accordingly, 186(47.6%) and 61(15.6%) respondents were replied to disagree and strongly disagree, while 61(15.6%) and 42(10.7%) respondents were replied agree and strongly agree and 61(15.6%) respondents replied undecided. Thus, from table 2.3 it can be stated that the majority of 186(47.6%) respondents were confirmed that the Regularized Land ownership by the poor has discriminatory.

There is an unclear practical process for the formal recognition of possession without compromising the culture and norms of poor people. On the other hand, the practice of discriminatory process also complained by the local communities during regularization since the town administration regularizing non-document evidence by giving maximum 500m² and for other less than set principles. Therefore regularization areas of Land ownership by the poor have been not practiced in line with local norms efficiently and transparent process without discriminatory.

Table 2.3. Response Rates of Respondents on the Indicator Of Mechanisms For Recognition Of Rights

The Regularized	town of	frespondent		
Land ownership by the poor in line with local norms without discriminatory	Gelan	Lega Tafo Lega Dadi	Total	Percent
strongly agree	12	30	42	10.7
Agree	30	31	61	15.6
Undecided	22	19	41	10.5
Disagree	98	88	186	47.6
strongly disagree	40	21	61	15.6
Total	202	189	391	100

Source: survey result, 2020

4.2.2. Non-Documentary Evidence Use Urban Land Rights

The implementation of a land management system requires the definition of this boundary. In addition to defining the boundary of urban land on which the group right is exercised the definition of the beneficiaries or group members is another delicate issue that requires trials and pilots. Landholders are the key sources of information to confirm informal rights on the land. Public hearings used to be efficient tools in study areas were expected to be equally important in the local community especially those demarcated in urban areas. Public hearings as a tool for recognizing non-documented evidence and the use of (elders) to connect the informal rules to the formal legal system. Some formalization of the urban lands also depends on the duration of the time which once includes all informal settlers also considered as no documentary evidence in urban areas. Small scale farmers who demarcated to urban boundary their land before they got a book of holdings are issued to them had no documentary pieces of evidence to prove. The only evidence that can be presented by the landholders was tax receipts in urban areas. The tax receipts were assumed as the proof for the use of the land for the particular taxation period. As indicated in table 2.4 the respondents were asked to rate their view on Non-documentary evidence is effectively used to help establish rights equally. Accordingly, 183(46.8%) and 48(12.3%) respondents were replied to disagree and strongly disagree, while 69(17.6%) and 40(10.2%) respondents were replied agree and strongly agree and 51(13%) respondents replied undecided. Thus, from table 2.4 it can be stated that the majority of 186(47.6%) respondents were confirmed that Non-documentary evidence was not effectively used to help establish rights equally.

According to interviews made with urban land officials the participatory way of working accepted by the towns was step by step approach including public hearings, adjudication of rights, land surveying, registration, and issuance of the certificate of holdings. The process is deployed to convert non-documentary evidence to legal landholding rights. The evidence collected and approved by consecutive public hearing activities is converted to legal rights after approval by public municipalities. Participatory methods and the way public hearings especially in local areas can be implemented to urban in the areas since the land or building does not abuse the land use planning. When the non-document evidence land could not in line with the proposed land use planning it does not suppose to be used as establishing the right and compensation did not pay. Therefore Non-documentary forms of evidence partially allow recognition of claims to the property with some bias when other forms of evidence are not available.

Table 2.4. Response Rates of Respondents On The Indicator Of Mechanisms For Recognition Of Rights

		town of	respondent		
		Gelan	Lega Tafo Lega Dadi	Total	
Non-	strongly agree	10	30	40	10.2
documentary evidence is	Agree	29	40	69	17.6
effectively	Undecided	35	16	51	13.0
used to help establish rights	Disagree	102	81	183	46.8
equally	strongly disagree	26	22	48	12.3
Tota	1	202	189	391	100

Source: survey result, 2020

4.2.3. Long-Term Urban Land Tenure Rights

The landholding system in Ethiopia does not include land ownership rights. The recognition of long-term unchallenged possession is not connected to holding right on the urban land. Slums and informal settlements are common in urban areas. The informal settlements in urban areas can be both legal and illegal. The long-term illegal possessions by squatters in different municipalities used to be destroyed sometimes even using force. As indicated in table 2.5 the respondents were asked to rate their view on the Long-term unchallenged tenure is formally recognized. Accordingly, 171(43.7%) and 55(14.1%) respondents were replied to disagree and strongly disagree, while 78(19.9%) and 37(9.5%) respondents were replied agree and strongly agree and 50(12.8%) respondents replied undecided. Thus, from table 2.5 it can be stated that the majority of 171(43.7%) respondents were confirmed that Long-term unchallenged tenure was not formally recognized.

The illegal settlers in urban areas were not in a position to claim compensation. The municipality used to give the notices and warnings before the task force is ordered to remove them. If they fail to take away their materials on the land the task force will be deployed to clear the area. The removal of illegal settlements is an ad-hock activity mostly linked to the need for land for new development initiatives in

the area.

Table 2.5. Response Rates of Respondents On The Indicator Of Mechanisms For Recognition Of Rights

Long-term unchallenged	town o	f respondent		
tenure is formally recognized	Gelan	Lega Tafo Lega Dadi	Total	
strongly agree	11	26	37	9.5
Agree	44	34	78	19.9
Undecided	28	22	50	12.8
Disagree	86	85	171	43.7
strongly disagree	33	22	55	14.1
Total	202	189	391	100.0

Survey result, 2020

In study areas, there is informal settler those did not recognize by urban lands sectors as the landholders. The settlers are in most cases moving down from rural to urban areas and from inner cities to fringe and some purchased land from farmers and the others occupied on vacant land illegally. Consequently, long term possession without proper legal documents exists in study areas. The possessions that are occupied illegally are mostly on state or communal holdings that are vacant during the time they are occupied. The legal settlers who cannot prove their holding rights by presenting legal site plans and parcel certificates but who can show evidence of occupancies such as tax receipts, telephone, and electricity connection fees are mostly considered as non-document evidence holdings. These holding types are considered as land right evidence that has no proper evidence for their holding rights. The traditional landholding rights are expected to be converted to formal holding right after passing through legal processes and checks and therefore they are not subject to eviction. Therefore legislation exists to formally recognize long-term, unchallenged possession but applies only to a specific type of land that accepted or fulfills legal procedure among the town administration.

4.3. Enforcement Urban Land of Right

An increased frequency of urban land transfers makes urban land becomes more valuable, and then the Enforcement of urban land rights has to put existing rights or transfers rights in low-cost mechanisms. The detail of the enforcement of urban land right discussed as follows

4.3.1. Accessible Opportunities for Tenure Individualization

Formalization of urban residential housing does not feasible and affordable because there are many problems from identifying the non-document evidence among the urban areas which very vulnerable to pet corruption. The requirements for regularized housing in urban are unaffordable and many applicants of the informal settlement were not to make happy with the requirements. The regularization regulation and strategy enriched with participatory tools injected at each stage of the process by including regular community meetings of the public in the

process and community-centered grievance handling mechanisms are the missing important stages in the study areas. As indicated in table 3.1 the respondents were asked to rate their view on the legal framework on urban land as non-discriminatory. Accordingly, 185(47.3%) and 79(20.2%) respondents were replied disagree and strongly disagree,

while 65(16.6%) and 27(6.9%) respondents were replied agree and strongly agree and 35(9%) respondents replied undecided. Thus, from table 3.1 it can be stated that the majority of 185(47.3%) respondents were confirmed that the legal framework on urban land was discriminatory.

Table 3.1.	Response rates	of respondents	on the indicator of Enforcement	ent Urban Land of Right
------------	----------------	----------------	---------------------------------	-------------------------

		Town of	respondent		Percent
		Gelan	Lega Tafo Lega Dadi	Total	
	strongly agree	15	12	27	
	Agree	28	37	65	
The legal framework on urban land is	undecided	23	12	35	
non-discriminatory	disagree	102	83	185	
	strongly disagree	34	45	79	
Total		202	189	391	

Survey result, 2020

Besides illegal settlers have partially participated in key stages of the regularization process. Some awareness is created for settlers on the regularization process on specified regulation of regularization process and participation of adjoining owners & land office representatives in the determination of right which lacking much more publicity element which is very vulnerable to the corruption in the study areas. The requirements of formalization of urban planning and parcel standard are indicated inconsistency treatment as those properties affected by urban planning and parcel standard are likely for demolishing their properties with no compensation and only some people benefit from the replacement of urban land with some restriction.

4.4. Urban Land Cadastre

Urban land management is a key intervention area to determine the tenure, use, and value of urban land through the establishment of a legal cadastre in the 2nd GTP period in Ethiopia. According to five years of strategic plan assessments by Oromia land bureau and towns, administrations' complex challenges are existing in urban land-related issues. The assessment underlined that the lack of clear and coordinated land development and management system has been a major bottleneck for the development of the country as general and study areas as particular urban centers. The document further elaborated the main feature of urban land management in town administrations is manifested by lack of secure, accurate, up-to-date, modern, and efficient land registration and information systems that affect mainly land and property transaction, weak land tax system and further results in distortion of urban land and property market. There exists a lack of up-to-date and complete maps to provide the required information on urban boundaries, urban land use, and cadastral index maps. As such, decisions on future urban developments are usually based on incomplete information. Urban Land and property

transactions are made costly and slow due to complicated and time-consuming procedures. In some issues, Land tenure rights are often unclear, which can result in significant court case costs. Due to poor planning and implementation strategies little has been achieved to solve the revealed problems related to establishing a complete urban cadastre and land registration systems as general.

The survey result revealed that in study areas the implementation of a cadastral project to register all property owners of land and landed properties could not start to be valued and taxed yet. Whereas rapid urban expansion in the towns escalated the demand for additional spaces for new development and the supplies are far behind to meet the ever-growing demand. This contributed to the growth of slums, informal settlements, and state land encroachment around the peripheries of the town administration, Ababa city boundary, and Lega Tafo Lega Dadi and Gelan town. In response to this, the regional land cadastre project bureau in collaboration with Gelan and Lega Tafo town administration lately attempt to implement the cadastre which is not implemented yet. However, it is found that the implementation of such projects is so challenging without having reliable, consistent records-keeping systems for real property rights that define who owns what, when, and where. Nonetheless, the regional state has identified the implementation of a cadastral surveying and land registration project in all towns and cities that have more than 20,000 inhabitants in the coming few years including Gelan and Lega Tafo town which still do not put into practice. Therefore all individual land in urban areas is not recorded and mapped.

4.4.1. The Illegal Urban Land Sale

In principle, the land sale is forbidden by the FDRE constitutional law. According to the survey result out of 391 in study areas, 69% of household respondents acquired land

through the purchase. Although this figure is not significant compared with other means of land acquisition, it revealed the existence of the practice in urban areas.

Contrary to this, the large majority of the farmers delaminated to the urban periphery prefer to sell land illegally, rather than compensate by the government. Because the compensation given by municipal is less than

the land sold through the informal transaction. For instance data from the focus group, the discussion indicates municipal that compensation given for land per meter square does not adequately change the life of displaced societies thus why landholders prefer to sell through informal transactions than state compensation.

Table 4.1. The below table shows the difference between compensation given by state and informal land transactions in urban areas

Town	Compensation is given through state m ² (EthBirr)	Average of land transferred via auction m ² (EthBirr)	Average of land transact via informal sale m ² (EthBirr)
Gelan	111	5000-7000	500-1000
L/Tafo/l/dadi	110	6000-10,000	600-100

Source; survey result, 2020

Accordingly, table 4.1 revealed that there is a big difference among compensations paid by municipal and informal land markets, thus why the landholder prefers to sell his/her land informally. Consequently, these imbalances of payment paved the way for the increase of the squatter and illegal settlement in the majority of the town in Ethiopia. The

increase of illegal building in towns from time to time which is causing socio-economic crisis among the illegal settlers and also the government because many informal settlers buildings have the chance to demolish unless there some exception to regularization.

Table 4.2. Identified illegal building houses and Demolished building houses since 2016-2020

No	Тогия	Identified illegal house		Demolished			
NO	Town	House	Fence	Total	House	Fence	total
1	L/TafoL/D	13612	351	13963	9424	429	9853
2	Gelan	736	106	842	344	114	458
	Total	14348	457	14805	9768	543	10311

Source; L/tafo L/dadi and Gelan town administration, 2020

Table 4.2 shows that the practice of illegal land transactions in the majority of the town's proximity to Addis Ababa in urban and peri-urban areas. In addition to these, the GTP II reports of the Oromia regional state land administration bureau show that more than 63155 illegal houses from 19 towns including the study areas were demolished. In most cases, one factor for illegality emanated

from the imbalance between the demand and supplied side of land for urban development and the inability of town administration to manage the land. As a result of urban land and basic services are beyond the demand for low and middle-income society through formal institutions, people began to look for the other way out.

 Table 4.3. The demands of the people apply for cooperating housing and its implementation in Gelan and L/Tafo L/Dadi towns

Town	Apply people for cooperating housing		Land delivered for cooperative housing		Gap		Percent	
	No of Cooperate house	Individual	No of cooperating house	No of individual	Cooperate H	Individual	No coop. H.	No of indiv
Gelan	303	6366	224	3816	79	2550	73	60
L/TafoL/dadi	687	11,000	215	3569	474	7431	31	32
Total	990	17366	439	7385	553	9981	44	43

Source: L/Tafo l/dadi and Gelan town, 2020

Table 4.3 indicates that from 17366 applied for residential land only 9981(43%) land was delivered for the cooperating house in Gelan and Lega Tafo Lega dadi town administration. This shows that there is a high interest in residential houses in both town administrations which is unable to cope up with the demand of the people. Furthermore, the expansion of illegal land sales higher in lega Tafo lega Dadi than Gelan town. The FGD discussion and key informant interview

discussion indicate that the reason for the expansion of illegal land transactions depends on the inability of town administration to manage the land, lack of resources, lack of skilled manpower, low level of compensation given to the landholders. Moreover, Proximity to Addis Ababa and the direction of the town for the residential industry for all people of Ethiopia comes into the center from whole countries, and lack of effective land management in areas

taken as the reason for the expansion of illegal settlers than the others. Besides the existence of illegal setters become an obstacle for land use planning implementation and infrastructure development in town. where the demolition of this illegal brought socio-economic crisis among the people and incite political instabilities in areas. Even though Oromia regional state government tried to give a solution for formalizing the illegal land based on the duration which mainly focuses on the settlers before 24/10/2005 E.C, but still illegal land scrambling increasing from time to time in areas. The formalization of illegal settlers based on the duration of occupation also does not have clarity among illegal settlers and do not free from bias and it causes governance problems in the study areas. This shows the extent of governance problems vary from town to town based on the capability of management and commitment of urban management.

The mechanisms installed by the formal system to stop illegal land sales seem to increase the distress of the citizens and actors involved in these transactions. For instance, one of the employed mechanisms is the use of the coercion approach refers to all forms of legal measures that result in the forceful demolition of illegal settlers, especially in lega Tafo town. In most towns and cities of Oromia regional states, this approach has often been in the form of campaigns and use of the law and the courts to force illegal settlers to leave. Authorities in the town have in the past tried to evict the illegal settlers through the use of laws and the courts. These strategies are costly for the individuals and the responsible authorities as well. Therefore the number of illegal land sales is high in study areas.

4.4.2. Illegal Urban Land Transaction

Table 4.4. Response rates of respondents on the indicator of urban cadastre

		town of	respondent		
		Gelan	Lega Tafo Lega Dadi	Total	
The number of illegal land use right sales is low	strongly agree	6	16	22	5.6
	Agree	31	35	66	16.9
	Undecided	27	16	43	11.0
	Disagree	114	92	206	52.7
	strongly disagree	24	30	54	13.8
Total		202	189	391	100

Source: survey result, 2020

Though land markets are underdeveloped in the urban centers of Ethiopia a significant amount of capital money transacts in the economy. Since the enactment of the 271/2011 lease law, it is becoming obvious that determining the price of a ground lease by the bidding system improves the involvement of the urban land lease market in study areas. As indicated in table 4.4 the respondents were asked to rate

their view on the number of illegal lease transactions is low. Accordingly, 208(53.2%) and 33(8.4%) respondents were replied disagree and strongly disagree, while 56(14.3%) and 29(7.4%) respondents were replied agree and strongly agree and 65(16.6%) respondents replied undecided. Thus, from table 4.4 it can be stated that the majority of 208(53.2%) respondents were confirmed that the number of illegal lease transactions was high.

In principle, the land sale is forbidden by the competent Ethiopian constitutional law. According to the survey result out of 391 in both cities, administration household heads 69% of the responses acquired land through the purchase. However, most municipalities' delivery of land for different purposes in the bidding system still fails to accommodate the demand of urban residents. According to the 2019/2020 urban lease price index report published by Oromia regional states, the average bid winning price per square meter for mixed-use in Gelan and Lega Tafo cities was 426 Ethiopian Birr. Converse to these the average of land transferred through bid was the increase to 1900 per square meter in Gelan and 2800ethb in L/Tafo legal/Dadi town. These show the actual benchmark lease price set by the government increases more than 100 fold which is unaffordable for the majority of the urban.

Generally, in response to sharp price increase per square meter, the majority of urban citizens either reserved to actively participate in the land delivered through auction due to lack of capacity to finance or forced to look for illegal land transactions. Therefore, the current town administration land supplies for the market, and the price signals have to be studied under the context of understanding the viability of the land lease system trend and its policy objectives implications. Consequently, the number of illegal land transactions was high.

4.4.3. Women's Property Rights in Urban Lands

One of the underlying public policy principles of the Government of Ethiopia stipulates that all interventions have to be gender-sensitive and can ensure equitable development for all women and men. Consistent with these public policy principles, Article 35 of the Ethiopian Constitution (1995) restates principles of equality of access to economic opportunities, including the right to equality in employment and land rights. During the implementation phase of land rights', cadastral surveys, and registration women's land rights sought a high level of attention and care at the policy level. Moreover, all federal and regional land laws boldly recognize women's land rights equal to men. But in practice, there is a limited number of women who participated in landholders' urban area and there is no affirmative action has been taken place to make them benefit. For instance, according to data shows in Lega Tafo Lega Dadi town only 59 women got residential land in 2016-2020. These data show that the women don't benefit from urban land delivery accord to the policies set principles.

Table 4.5. Response rates of respondents on the indicator of urban cadastre

		town of respondent			
		Gelan	Lega Tafo Lega Dadi	Total	
Women's property rights in lands as accrued by relevant laws are recorded	strongly agree	10	21	31	7.9
	Agree	41	51	92	23.5
	undecided	21	18	39	10.0
	disagree	101	86	187	47.8
	strongly disagree	29	13	42	10.7
Total		202	189	391	100

Source: survey result, 2020

As indicated in table 4.5 the respondents were asked to rate their view on Women's property rights in lands as accrued by relevant laws are recorded. Accordingly, 187(47.8%) and 42(10.7%) respondents were replied to disagree and strongly disagree, while 92(23.5%) and 31(7.9%) respondents were replied agree and strongly agree and 39(10%) respondents replied undecided. Thus, from table 4.5 it can be stated that the majority of 187(47.8%) respondents were confirmed that Women's property rights in lands as accrued by relevant laws were not recorded.

In addition to these, the consideration given to protecting the interests of wives living in a polygamous marriage is worthy of affected because during the regularization and delivery of land they are considered as one household. Generally, the Equality of women's property rights to those of men is established by law, but there are considerable limitations to exercising such rights in practice and Women's property rights in lands as accrued by relevant laws were not recorded properly.

4.5. Restrictions on Urban Land Rights

The government can impose limits on the types of rights or how these rights can be exercised by individual right holders, such limits should be based on a careful assessment of the cost and benefit of different options, should aim to achieve desired environmental, health, security and other impacts at low cost, and should not disproportionately affect certain groups of right holders. But in study areas, urban land restrictions are beyond the reach of large portions of right holders and were not consistent with principles of good land governance. The detail of restrictions on urban land rights discussed as follows

4.5.1. Restrictions on Urban Land Transferability

According to FDRE article 40 of the constitution, the right to ownership of urban and rural land is vested in the state; accordingly, the government has to take urban land through expropriation and restricts its use via urban land use planning and management process. Limitations on urban land ownership and transaction on the FDRE constitutions, article 40(3), it is officially enforced that urban land shall not be subject to other means of exchange. In the same manner,

article 40(3), the right to ownership of rural and urban land is exclusively vested in the state and peoples of Ethiopia. The regulatory restrictions on ownership and sale of land by owners entitled with use right have provided a range of benefits in urban development and redevelopment, easier for infrastructure installation, securing land for social and physical infrastructure through the state power of an eminent domain. Yet, the restrictions have imposed legal uncertainties forgive resources on the part of the owner due to insecurity which in turn impacted private investment and the development of the financial market that are essential for economic development. As indicated in table 5.1 the respondents were asked to rate their view on the restrictions regarding urban land transferability effectively serve a public purpose are enforced. Accordingly, 186(47.6%) and 49(12.5%) respondents were replied to disagree and strongly disagree, while 82(21%) and 28(7.2%) respondents were replied agree and strongly agree and 46(11.8%) respondents replied undecided. Thus, from table 5.1 it can be stated that the majority of 186(47.6%) respondents were confirmed that Restrictions regarding urban land transferability effectively serve public purpose was not enforced.

Table 5.1. Response rates of respondents on the indicator of Restrictions on Urban Land Rights

			n of ndent			
		Gelan	Lega Tafo Lega Dadi	Total	Percent	
Restrictions regarding urban land transferability effectively serve public	strongly agree	7	21	28	7.2	
	Agree	42	40	82	21.0	
	Undecided	24	22	46	11.8	
	Disagree	103	83	186	47.6	
purpose are enforced	strongly disagree	26	23	49	12.5	
Total		202	189	391	100	

Source; survey result, 2020

An interview conducted with land experts revealed that, the state has to play partly the role of the only protector of land as the state land is encroached by farmers and squatters. These actions of the state made landowners transact land in the informal land market without the intervention of the state converse to article 40(3). Furthermore, the government enacted a proclamation for restricting transfer price (by claiming 95% of land value increment) for underutilized land to discourage speculators. Nonetheless, the government has failed to stop speculation as the transaction is executed through smart and binding dealing mediated by brokers and the dealing is usually in the form of internal dealing provided that the lessee transfers the right after the completion of 50% of construction, which implies speculation in indirect and intricate form. Besides, taking the lion share of land value increment by the municipal in addition to collecting the

lease price in the name of public purpose brings governance problem among the urban community. Therefore Restrictions regarding urban land transferability effectively serve public purpose were not effectively enforced.

4.5.2. Restrictions of Urban Land Ownership

The urban landholding registration proclamation no.818/2014 article 4(1) recognizes uniform protection of landholding rights of private, joint holders, associations, and government and non-government institutions and article 30,(1) recognize the registration of all rights, restrictions, and responsibilities of old possessions and lease holdings concluded with the appropriate government body in the course of the creation of landholding right.

The regulation does not recognize the registration of informal settlements unless administered through the lease holding administration. Besides registration does not recognize lately formed squatters contravening the lease proclamation and regulation.

Therefore Owner types don't comprehensively included the registration of informal settlement and lately formed squatter settlement unless administered under the lease system.

Furthermore As per proclamation no. 721/2011, article 6, (2), when parceling of plots of urban land under the approved national standard and urban plan, in the course of converting old possession into leasehold under sub-article 1 of this article results in the reduction or increase of the size of the plot. As per proclamation no. 721/2011, article-6,(4,) to regularize possessions held without the authorization of the appropriate body, the possessions which have to be found acceptable following the urban plan and parceling standards following regulations to be issued by the city administrations shall be administered in lease holdings. According to the above proclamation and articles, chartered cities and the region have developed regulations for limiting minimum and maximum parcel size as per standards in their context which is not uniform in practice within the town found under the same regional states. Therefore the minimum and maximum parcel size restriction for replacement land for those properties liable for expropriation vary from one town to the others. For Gelan (105-500m²), and Lega Tafo (160-500 m²) while in case of land expropriation for a public purpose, there is a restriction on parcel size provided as replacement land for those relocated due to redevelopment.

The regulation enforces parcel size restriction and the severity of restriction is high for informal settlements contravening planning regulations and for those owners relocated to other parts of the town due to urban expansion. The regulation on parcel size restriction is not fully enforced practically as stated in a rule adopted by the town. The survey result shows that; the parcel size of some proprietors could be greater than the restriction maximum size. For instance the case of Lega Tafo some residents even though they are informal settlers, but acquire land in the name of

non-document evidence about 500m² while the maximum parcel size as per regulation based on the duration of occupation for informal settlers is 200m². Finally, the restriction on ownership and sale of land by private owners has benefited from expropriating land for social and economic infrastructure. While, on the contrary, the restriction has imposed legal uncertainties for committing resources on the part of the owner with a fear of insecurity of tenure, eviction, loosening of social bondage, increase affordability cost for the poor as they are relocated on the periphery. Therefore Restrictions regarding urban land ownership effectively serve public purpose were not enforced.

4.5.3. Restrictions of Urban Land Use (Disaster Risk)

Survey result indicates that on the restricted zone of the urban land use plan (risk-prone areas), consolidated settlements are seen and squatter settlement is increasing from time to time in urban areas. For instance, both Gelan and L/ Tafo L/ Dadi towns do not provide any deed for risk-prone areas accommodated as per regularization specifying as the restriction in the master plan. In both towns neither in the process of resettling nor resettled the people informal settle and squatter in areas. Basically on land use planning, restricted zone risk-prone areas officially identified are supposed to restrict but in practically building /informal settlement are seen in open space, buffer zone, green areas, and the others. Informal settlements and squatters are seen in areas allotted for green areas and open space as per statutory urban plan. Furthermore, the interview made with experts of land management indicates that both town administration some either urban manager have no in detail awareness of the risk-prone or intentionally allow to abuse the areas of risk-prone in the land use plan implementation. So according to my observation and interview made with key informant groups both town administration has no plan to resettlement the informal occupiers and restricted plan to protect any informal settlement in urban areas, accordance with the land use plan statutory. Therefore Restrictions regarding urban land use did not effectively serve public policy objectives.

4.6. Civic Participation on the Urban Land in the Decision-Making Process

Urban Land management institutions and the procedures they perform depend on the degree to which the policy framework guiding institutional practices is backed by the public consensus rather than by the view of them being controlled by powerful groups. But in study areas, there was weak community participation and ways to measure progress toward achieving urban land policy goals and the clarity of mandate for monitoring and publicizing progress toward achieving those goals and understood by those affected. The detail of Civic engagement on the policy framework discussed as follows

4.6.1. Land Policies and Regulations Development

According to the FDRE Constitution, 1995 (Art.51/5) empowers the federal government to enact laws for the utilization and conservation of land and other natural resources whereas according to art. 52(d) the regional states have the power to administer land and another natural resource according to federal laws. Therefore the enactment of land laws and policies vested in the hands of the federal government. As indicated in table 6.1 the respondents were asked to rate their view on the Restrictions regarding urban land transferability effectively serve a public purpose are enforced. Accordingly, 199(50.9%) and 40(10.2%) respondents were replied to disagree and strongly disagree, while 84(21.5%) and 23(5.9%) respondents were replied agree and strongly agree and 45(11.5%) respondents replied undecided. Thus, from table 6.1 it can be stated that the majority of 199(50.9%) respondents were confirmed that Land policies and regulations were not developed in a participatory manner involving all relevant stakeholders.

Table 6.1. Response rates of respondents on the indicator of Civic participation on the urban land in the Decision-Making Process

			town of respondent		
		Gelan	Lega Tafo Lega Dadi	Total	
Land policies and regulations are developed in a participatory manner involving all relevant stakeholders	strongly agree	11	12	23	5.9
	Agree	34	50	84	21.5
	undecided	22	23	45	11.5
	disagree	115	84	199	50.9
	strongly disagree	20	20	40	10.2
Total		202	189	391	100

Source; survey result, 2020

In addition according to interview with key informant group the enactment and endorsement of the laws and policy at the federal level don't include the wider participation of the public at large, media announcement is made to collect comments from the cities and country at large. The experiences of policymaking in Ethiopia at federal and regional levels are generally initiated by implementing government institutions. The representatives of the people at the federal and regional levels lack detailed information unless they go and discussed with their constituency which does not take place yet. Hence it lacks rationality and fortification process with, urban community, and the majority of stakeholders participate in a draft policy to policymakers for endorsement. This in principle explains the participation of people during the approval of the laws through their representatives and direct participation has some refrain and decisions that affect some sections of the community are made without prior consultation. Furthermore according to discussion with study areas

stakeholder decision-making process in land use planning at the town level also has its limitation while land use planning prepares up to its implementation based on the consent of technocrat of the lands sector. Majority of urban land for urban residents through cooperation housing, land bid, public land transfer to the investor delivered without the consultation of urban communities. Generally, community was not allowed to involve in decision making and they were forced to accept benefits set by the government on different levels. Thus, the overall process was not community-centered and participatory rather technocrat and officials interested based during the plan preparation and implementation process. The people lack the power to negotiate on equal terms and had no decision making power which is very suspected to inequitable and discrimination decision-making process while land activities public land transferred individual, land delivery, land compensation, and decision-making process. Therefore Land policies and regulations were not developed in a participatory manner involving all relevant stakeholders.

4.6.2. Urban Land Right and Use Information

Table 6.2. Response rates of respondents on the indicator of Civic participation on the urban land in the Decision-Making Process

		town of res	spondent		
		Gelan	Lega Tafo Lega Dadi	Total	
Land right and use	strongly agree	15	18	33	8.4
information is shared by public bodies	Agree	42	60	102	26.1
	Undecided	29	16	45	11.5
are regularly	Disagree	89	70	159	40.7
reports are publicly accessible	strongly disagree	27	25	52	13.3
Tot	Total		189	391	100

Survey result, 2020

The urban land policy shall be prepared, the preparation of land policies and laws needs to take reasonable time for consultation, and seek comments through a thorough involvement of relevant stakeholders is very essential. According to the interview made with the local communities and experts of the urban land sector, the implementation of the land laws is not regularly be supervised by lawmakers and responsible bodies. As indicated in table 6.2 the respondents were asked to rate their views on the Land right and use information is shared by public bodies are regular reports are publicly accessible. Accordingly, 159(40.7%) and 52(13.3%) respondents were replied to disagree and strongly disagree, while 102(26.1%) and 33(8.4%) respondents were replied agree and strongly agree and 45(11.5%) respondents replied undecided. Thus, from table 6.2 it can be stated that the majority of 159(40.7%) respondents were confirmed that Land rights and useful

information was not shared by public bodies regularly reports and not publicly accessible. thus it affects the urban land management efficiently work.

There were no responsible bodies that evaluated land policy implementation based on set principles and take responsibility for failures at the town administration level. Also, the implementation of the laws does not evaluate at different levels institutionally as a result of the inefficiencies and lack of synergies among stakeholders for detailed institutional performance analysis. A public participation document indicates that the process of urban land use plan preparation and implementation exist in the regional and town level. But urban expansion and infrastructure development were not publicly available with sufficient anticipation and a systematic process to deal with land rights by those affected in a way that is not fully in line with existing documents of the land sector standards. As per the document, the community or a stakeholder group affected by particular projects needs to be consulted and there ought to be community and public partnership that was not practically enforced. Yet, the feeling of the community and stakeholders of urban areas to whom the questionnaires were administered not accepted as general As a result of these Land right and use information is shared by public bodies was not regularly reports and publicly accessible.

5. Conclusions

The government set out policy direction and designed strategies to play a positive role in improving urban land governance to address the quest of tenure security through functional legal cadastre designed by the federal and regional government almost does not implement in study areas. Urban land tenure rights partially do not legally recognize and protected in practice. In federal and regional states and study areas particularly, there is no legal framework and policy direction that define the culture of aboriginal community related to urban land, hence aboriginal communities are often marginalized and vulnerable to social, cultural, and economic problems. Regardless of urban land law recognizes the rights to make transactions for individuals or groups with some restriction of transfer price legally exist but not enforced by town administrations. Undefined land for public purpose also does not encourage landowners to efficiently use their urban land since most public land can be transferred to undefined private uses. As per proclamation no.721/2011 as per article 24(4), market-based increment in urban land values is not considered for collateral purposes. Shortage of qualified personnel operating, material, and resources are very challenging in the implementation of urban land tenure in town administrations.

The process of Mechanisms for recognition of rights was not aligning with the norms of the people. There was no clear, practical process for the formal recognition of possession compromising the poor people and in line with local norms in efficiently and transparent process. When the non-document evidence land does not align with the proposed land use planning it does not suppose to uses as establishing the right and compensated.

The Enforcement of rights through the formalization of urban residential housing is not feasible or affordable because there are problems of identifying the informal or non-document evidence among the urban areas which very vulnerable to pet corruption. The requirements for formalizing housing in urban areas process is long and in some cases not clear, affordable but many applicants from informal areas complaining about the town for the long process and bureaucracy in the sector. The mechanisms practiced by the institutions to stop illegal settlement expansion seem too unacceptable among the urban communities and actors involved in these transactions. As a result of illegal land scramble increase from time to time because individual land in towns was not recorded and mapped. One of the employed mechanisms is the use of coercion approach which forcefully demolished illegal building in towns, these results in socio-economic crisis in urban land management and causes governance problems.

Restrictions on rights on ownership and sale of land by private owners have benefited from expropriating land for social and economic infrastructure. Contrary, the restriction has imposed legal uncertainties for investment properties on part of the landholder with a fear of insecurity of tenure, eviction, loosening of social bondage, unfair compensation, and relocation on the periphery. The government enacted a proclamation for restricting transfer prices for underutilized land to discourage speculators. Nonetheless, the government has failed to stop speculation as the transaction is executed through smart and binding dealing mediated by brokers, thus restrictions regarding urban land transferability serve public purpose was not practical to enforce.

Finally, the decision-making process in land use planning in federal, regional, and town levels also has its limitation from land-use policy and regulations preparation up to its implementation. The legal framework on urban land as per the document, the community or a stakeholder group affected by particular projects do not consult and a public partnership was not practically enforced and no responsible body who evaluated land policies implementation based on set principles and take responsibility for failures in town administration level and these research conducted in a towns that according the categories of ministry of urban developmet housing (MOUDH,2006)a found under the categories of large towns thus it helps for interested researcher further conducted on the other metro categories of the cities and towns.

REFERENCES

[1] Alemie B (2015), Urban Cadastres for Urban Land Governance: A Sociotechnical Analysis. ph.d. dissertation to obtain the degree of doctor at the University of Twente, Netherlands.

- [2] Bandeira, P., Sumpsi, J. M., & Falconi, C. (2010). Land Use Policy Evaluating Land Administration systems: A Comparative method with an Application to Peru and Honduras. Land Use Policy, 27, 351–363. DOI:10.1016/j.landusepol.2009.04.005.
- [3] Berhanu A, Jaap Z and Rohan (2015) Assessing Urban Land Governance in Ethiopian Cities (2002–2011): Lessons for the 2011 Urban Land Management Policy.
- [4] Burns, T., and K. Dalrymple, (2008). 'Conceptual Framework for Governance in Land Administration', Australia Article of the Month August.
- [5] CIA (2007). World Fact book, Population projections out to the year 2100.
- [6] Dinka, Tessema, et al, (2016), The Challenges and Prospects of Good Governance Practice in Land Administration, case of Shambu town, Jimma Ethiopia Journal of Good Governance and Sustainable Development in Africa (JGGSDA) Website: http://www.rcmss.com. ISSN: 2354-158X (Online) ISSN: 2346-724X (Print.
- [7] FAO, (2007) Good Governance in Land Tenure and Administration. Vol. 9. Food & Agriculture Organization of the UN (FAO).
- [8] FAO, (2009) Towards Improved Land Governance. Land Tenure Working Paper 11, by David Palmer et al. in Collaboration with Clarissa Augustinus, Paul Munro-Faure, Mika-Petteri Törhönen, Anni Arial, Rome.
- [9] FDRE (1995). The Constitution of the Federal Democratic Republic of Ethiopia. *Proclamation No. 1/1995*. Addis Ababa, Ethiopia: Negarit Gazeta.
- [10] The Constitution of the People's Democratic Republic of Ethiopia, Proclamation 1 of 1987. Negarit Gazetta: Year 47, Year 1 No.1.
- [11] FDRE (2002). A Proclamation to Provide for the Re-enactment of Lease Holding of Urban Lands. *Proclamation No. 272/2002*. Addis Ababa, Ethiopia: Negarit Gazeta.
- [12] K. Deininger, H. Selod, A. Burns, 2011 he Land Governance Assessment Framework.
- [13] Korff, (2019), the meaning of land to aboriginal people, http://www.creativessprits.info/abroginalculture/iand/meanig -of-land-toabroginal-peopleretrieved14 may 2020.
- [14] Ministry of Urban Development and Construction/Ethiopia (2006) urban category.

- [15] Nigussie, (2016) Application of Good Governance Principles and Management in Addis Ababa Challenges in Yeka Sub-city, UN Published.
- [16] Olowu, D. (2002). Governance in Developing Countries: The challenge of multi-level governance. In Seventh International Seminar on GIS in Developing Countries. Enschede, The Netherlands: GIS Development.
- [17] Payne's. G, (2016) 'Land governance in the context of urbanization and climate change: Linking the rural and the urban, LANDac Annual International Land Conference (link is external).
- [18] Qian. L (2014) Evaluation of urban Land Administration From Good Governance Perspective case study of an informal settlement in Kathmandu Valley Enscheda Netherland.
- [19] Samsudin. S, (2011) A Review of Organizational Arrangements in Malaysia Land Administration System towards Good Governance: Marrakech, Morocco, 2011.
- [20] Takele, Melese, Kwame (2014) Strengthening Good Governance in Urban Land Management in Ethiopia A Case-study of Hawassa Ethiopian, Ethiopia, Journal of Environment and Earth Science www.iiste.org ISSN 2224-3216 (Paper) ISSN 2225-0948 (Online) Vol.4, No.15, 2014.
- [21] Temesgen solomon, 2020 Legal and Institutional Frameworks Regulating Rural Land Governance in Ethiopia: Towards a Comparative Analysis on the Best Practices of Other African Countries.
- [22] TGE T.G.O.E (1993). Urban Land Lease Holding Proclamations, Proclamations No 80/1993. Addis Ababa, Birhan ena Selam Printing press.53rd year no.4092.
- [23] T. Ngoga, F. Ntaganda, k. Tushabe et al. 2017 Land Governance Assessment Framework.
- [24] UN (2008) United Nations Declaration on the Rights of Indigenous Peoples United Nations Declaration on the Rights of Indigenous Peoples.
- [25] Wapwera, S. D. 1, Mallo D.M. 2 and Jiriko, G. J. (2015) Institutional framework and constraints in the urban and regional planning system in Jos Metropolis, Nigeria.
- [26] World Bank (2013) Land Governance Assessment Framework: Implementation Manual for Assessing Governance in the Land Sector, implementation manual.
- [27] The World Bank, 2007 Assessing & monitoring governance in the land sector: The Land Governance Assessment Framework.